

SITE ID: AP-6B-A-NO. 4 RD-A					
CATEGORY 1 - NO. 4 ROAD		POSTED SPEED, km/h	50/70		
OATEGORT 1-NO. 4 NOAD		1 GG 12B G1 22B, KIII/II	00/10		
ANTICIPATED AADT, VEH / DAY	NA ANTICIPATED SADT, VEH / DAY		NA		
NOTE: TRAFFIC DATA IS SOURCED FROM CITY OF CHILLIWACK					
TCP NUMBER	01-13283-S6-M002-HS-PLN-0372				
DURATION OF WORK	LONG				
RISK ASSESSMENT REVISION	SEE APPENDIX F				
OVERLAPPING STRATEGY DOCUMENT	OVERLAPPING WORK ZONE PROCEDURE DOCUMENT				
	(01-13283-SG-M002-GN-PRO-0001 R0)				

	DYNAMIC ME	SSAGE SIGN	SEQUENCE*		
CYC	CYCLE 1		CYCLE 2		
PHASE 1 (3 SEC)	PHASE 2 (3 SEC)	>REPEAT>	PHASE 1 (3 SEC)	PHASE 2 (3 SEC)	
CONSTRUCTION	PREPARE		CONSTRUCTION	PREPARE	
ZONE	ТО		ZONE	ТО	
AHEAD	STOP		AHEAD	STOP	

<sup>\*</sup>PDMS MESSAGE MAY BE MODIFIED PER SITE CONDITIONS

## **GENERAL NOTES:**

- PIPELINE AND ACCESS LOCATIONS TO BE CONFIRMED ON SITE BY THE CONTRACTOR. TRAFFIC CONTROL MEASURES SHALL BE LAID OUT FROM THE EDGE OF THE ACCESS.
- ALL SIGNS SHALL MEET BC MINISTRY OF TRANSPORTATION AND INFRASTRUCTURE (BC MOTI) SPECIFICATIONS FOR STANDARD HIGHWAY SIGN MATERIALS, FABRICATION, SUPPLY, INSTALLATION AND MAINTENANCE. CONTRACTOR IS TO NOTIFY THE TRAFFIC ENGINEER IF TRAFFIC CONTROL MEASURES OVERLAP WITH ADJACENT ACCESS MANAGEMENT PLAN.
- CONTRACTOR TO COVER ALL EXISTING CONFLICTING REGULATORY SIGNS WHEN THIS TRAFFIC CONTROL LAYOUT IS IMPLEMENTED AND ACTIVE.
- 4. CONTRACTOR TO PLACE SIGNS SUCH THAT DRIVEWAY ACCESSES AND ROAD CROSSINGS ARE NOT IMPACTED.
- 5. FOR CONSTRUCTION TIMING AND DURATION, REFER TO THE PERMIT OF THIS LOCATION. THE KEY WORK ACTIVITIES WILL INCLUDE, BUT NOT LIMITED TO, EQUIPMENT MOBILIZATION, MATERIAL STAGING, PIPELINE AND PUMP STATION CONSTRUCTION AND EQUIPMENT DEMOBILIZATION. REFER TO THE TRAFFIC AND ACCESS CONTROL MANAGEMENT PLAN (TACMP) FOR GENERAL RESTRICTIONS, SPECIAL EVENTS, AND OTHER CONDITIONS ASSOCIATED WITH EACH SITE.
- 6. THE CONSTRUCTION TRAFFIC WILL COMPOSE OF TRUCKS HAULING EQUIPMENT AND MATERIALS AS WELL AS CREW TRANSPORT TO ACCESS TO/FROM THE WORKS. THE ESTIMATED VOLUME (REFER TO PERMIT) MAY RESULT IN MINOR REDUCTION OF SPEED UP TO 30km/h, AND OR TEMPORARY STOPPING WITH AVERAGE DELAY LESS THAN 5 MINUTES, AND NO LONGER THAN 15 MINUTES.
- 7. THE SPEED USED FOR THE TRAFFIC CONTROL MEASURES IS AS PROVIDED BY THE CONTRACTOR. CONTRACTOR TO CONFIRM ON SITE.
- IN TIMES OF MINIMAL ACTIVITY AT ANY PERMANENT ACCESS, ADVANCE WARNING TRUCK TURNING (W-317) SIGNS AND OTHER SUPPLEMENTAL SIGNS AS REQUIRED BY THE MINISTRY REPRESENTATIVE ARE TO BE ERECTED ON EITHER SIDE OF THE ACCESS IN ACCORDANCE WITH THE LATEST VERSION OF THE MINISTRY OF TRANSPORTATION AND INFRASTRUCTURE MANUAL OF STANDARD TRAFFIC SIGNS AND PAVEMENT MARKINGS, AND IN COMPLIANCE WITH ACCESS MANAGEMENT PLANS SPECIFIC TO EACH LOCATION, AS ACCEPTED BY THE MINISTRY.
- 9. IN TIMES OF MINIMAL ACTIVITY AT ANY TEMPORARY ACCESS, ADVANCE CONSTRUCTION TRUCK TURNING (W-172) SIGNS AND OTHER SUPPLEMENTAL SIGNS AS REQUIRED BY THE DESIGNATED DISTRICT OFFICIAL ARE TO BE ERECTED ON EITHER SIDE OF THE ACCESS IN ACCORDANCE WITH THE LATEST VERSION OF THE MINISTRY OF TRANSPORTATION AND INFRASTRUCTURE MANUAL OF STANDARD TRAFFIC SIGNS AND PAVEMENT MARKINGS, AND IN COMPLIANCE WITH ACCESS MANAGEMENT PLANS SPECIFIC TO EACH LOCATION, AS ACCEPTED BY THE MINISTRY.
- 10. CONTRACTOR IS RESPONSIBLE FOR PLACING CONSTRUCTION WARNING SIGNS (C-018-1A, C-029) ALONG ALL SIDE STREET APPROACHES WITHIN THE CONSTRUCTION SIGNAGE LIMITS OF THE ACCESS, AS NEEDED.
- 11. THIS TRAFFIC CONTROL SETUP IS TO BE USED DURING DAYLIGHT HOURS. FOR NIGHT OPERATIONS OR TRAFFIC CONTROL SETUP IN THE HOURS OF DARKNESS AS PER THE HOURS OF THE APPROVED PERMIT/H1080, THE FOLLOWING IS REQUIRED TO CONFORM WITH THE MINISTRY'S REQUIREMENTS PER THE BC MOTI TRAFFIC MANAGEMENT MANUAL FOR WORK ON ROADWAYS (TMM):
- a) OVERHEAD LIGHTING SHALL BE USED TO ILLUMINATE THE WORK ACTIVITY AREA, EQUIPMENT CROSSINGS, AND OTHER POTENTIALLY HAZARDOUS AREAS.
- b) TCP APPAREL AND EQUIPMENT SHALL COMPLY WITH THE TMM REQUIREMENTS (INCLUDING ILLUMINATED BATONS).
- c) TMM RETROREFLECTIVE STANDARDS AND INSPECTION REQUIREMENTS FOR ALL TRAFFIC CONTROL DEVICES MUST BE MET.
- 12. CONTRACTOR TO RESTORE THE ROAD TO ORIGINAL CONDITION AFTER PIPELINE CONSTRUCTION.
- 13. APPENDIX F OF TRAFFIC CONTROL PLAN DETAILS: A) RISK ASSESSMENT, B) AFAD (AUTOMATED FLAGGER ASSISTED DEVICE) AND TCP REQUIREMENTS AND OPERATIONS PER WORKSAFE BC PART 18 OHSR, C) THE ENVIRONMENTAL TRAFFIC RISKS SPECIFIC TO THIS SITE.
- 14. SIGHT DISTANCE SPECIFIC TO THE SITE IS DETAILED UNDER DRIVER SIGHT DISTANCES 2.1 SITE FACTORS (RISK ASSESSMENT) AND IN APPENDIX F.
- 15. THERE WILL NOT BE ANY STORAGE OF MATERIALS WITHIN THE ROADWAY IN THE CLEAR ZONE (UNLESS APPROVED BY EOR) THAT IMPEDE THE SIGHT LINES AT THE ACCESS POINT.
- 16. WHEN TWO OR MORE ACTIVE ACCESS POINTS ARE IN CLOSE PROXIMITY TO EACH OTHER, THE SIGN SET UP AND TRAFFIC CONTROL WILL COMPLY WITH OVERLAPPING TRAFFIC CONTROL STRATEGY AS PER SECTION 2.5 WORK ZONES IN CLOSE PROXIMITY IDENTIFIED.
- 17. THE CONTENT OF THIS DRAWING REPRESENTS INFORMATION GATHERED AT THE TIME OF ITS DEVELOPMENT. THE WORK ZONE WILL BE REVIEWED AT THE TIME OF IMPLEMENTATION AND, IF THERE ARE SIGNIFICANT CHANGES OR ITEMS NOT CONSIDERED PROPERLY, THE DRAWING AND THE HAZARD ASSESSMENT WILL BE UPDATED ACCORDINGLY.

LIST OF DRAWINGS				
NO.	TITLE			
6B-A-NO. 4-A-TCPr_P1	TRAFFIC CONTROL LAYOUT PLAN COVER SHEET			
6B-A-NO. 4-A-TCPr_P2	TRAFFIC CONTROL LAYOUT PLAN			

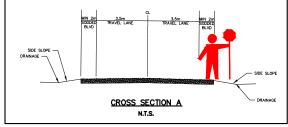
PERMIT TO PRACTICE	SEAL:	REVISIONS	SCALE:		) COME		TI	
		0 ISSUED FOR IMPLEMENTATION	JAN 10-23	] NOT TO		O SCALE		
WATT CONSULTING GROUP LTD		1 ISSUED FOR IMPLEMENTATION	JAN 12-23	DESIGNED:	DRAWN:	CHECKED:	APRVD:	]
SIGNATURE		2 ISSUED FOR IMPLEMENTATION	JAN 16-23	PN	PN	KM	KM	
		3		DESIGN VEHICLE:		DESIGN SPEED:		L
DATE		4				50/70	)km/h	
		5		PROJECT NO:		DRAWING NO:		1
PERMIT NUMBER: 1001432		6		3431.B01		6B-A-NO. 4-A-TCPr_P1		
ENGINEERS & GEOSCIENTISTS BRITISH COLUMBIA		7		DATE:		REVISION:		1
		8		JAN 10	0, 2023	:	2	



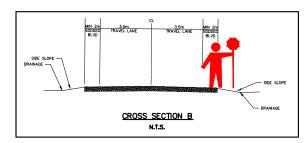


Calgary, Edmonton, Lloydminster,
Okanagan, Vancouver, Victoria
WATTCONSULTINGGROUP.COM

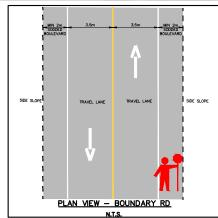


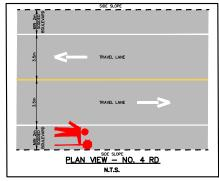


NOTE: DIMENSIONS SHOWN ARE SITE SPECIFIC



NOTE: DIMENSIONS SHOWN ARE





NOTE: DIMENSIONS SHOWN ON PLAN VIEWS ARE SITE SPECIFIC

8

## REVISIONS 0 ISSUED FOR IMPLEMENTATION JAN 10-23 1 ISSUED FOR IMPLEMENTATION JAN 12-23 DESIGNED: DRAWN: CHECKED: APRVD: PΝ PΝ KM KM 2 ISSUED FOR IMPLEMENTATION DESIGN VEHICLE: DESIGN SPEED: 50/70km/h PROJECT NO: DRAWING NO: 3431.B01 6B-A-NO. 4-A-TCPr P2

JAN 10, 2023

REVISION:

TRAFFIC CONTROL LAYOUT AP 6B-A-NO. 4 RD-A-TCPr BPLP TMEP SPREAD 6B

LEGEND:

SIGN MARKER

TCP CONTROL LOCATION

ACCESS (6B-A-NO. 4 RD-A)



Calgary, Edmonton, Lloydminster,
Okanagan, Vancouver, Victoria
WATTCONSULTINGGROUP.COM



SIGNATURE .

DATE.

PERMIT NUMBER: 1001432

ENGINEERS & GEOSCIENTISTS
BRITISH COLUMBIA